

Journal of Sustainable Development in Social and Environmental Sciences Journal Homepage: https://jsdses.journals.ekb.eg/



E-ISSN: 2812-6343

### Creating Spatial Database Infrastructure and Integrating Data among the Governorates of Riyadh Region

Mohamed Nasr Mohamed<sup>1</sup>, Manal Samir Shalapy Metwaly<sup>2,\*</sup>

The Kingdom of Saudi Arabia, which consists of 150 governorates and 13

regions, is among the first nations to gather descriptive and spatial data, create

geographical databases that benefit society and policymakers. Creating a

central database (SDI) for the governorates in the Riyadh region and

integrating data between them, with its headquarters located in the capital city of Saudi Arabia, Riyadh is the largest city in the Kingdom of Saudi Arabia and

the third most populous capital of the Arab world. Based on data from 2021,

the population of Riyadh is approximately 10.5 million, and the capital of

Saudi Arabia is regarded as one among the global cities with the quickest rate

of growth. The area of the city has grown from 1,800 km<sup>2</sup> to 3,115 km<sup>2</sup> at this

point. Each governorate operates independently, which makes it difficult to share information on local development and infrastructure projects amongst

them. This causes projects to be duplicated within a single governorate, and

costs money, time, and effort. In order to address these issues and provide a robust and current database, this research is carried out. Based on current and

regularly updated data from the governorates, reports can be produced from

them for every governorate, assisting the decision maker in making the right

<sup>1</sup> Department of Information Systems, Faculty of Computer and Informatics, Zagazig University, Egypt.

ABSTRACT

choice.

<sup>2</sup> Department of Geography and Geographic Information Systems, Faculty of Arts, Port Said University, Egypt.

\* Email address: <u>manal.samir@arts.psu.edu.eg</u>

doi 10.21608/JSDSES.2024.300637.1031

#### **ARTICLE HISTORY**

Receieved: 1-7-2024 Revised: 19-8-2024 Accepted: 20-8-2024 Published: 23-8-2024

#### **KEYWORDS**

Spatial Data Infrastructure SDI Integration SQL Server Database Enterprise Model ETL by FME



©2024 The Authors. This is an open access article licensed under the terms of the Creative Commons Attribution International License (CC BY 4.0). http://creativecommons. org/licenses/by/4.0/

#### 1. Introduction

The deficiency of the existing complex environment of different data formats, scales, storage, and accessibility with no specified user permissions increased the need of efficient and accurate digital maps (Ali, 2015).

Data is an essential component of geographic

information systems, including descriptive data and spatial data. Metadata in geographic information systems contributes to describing the geographic characteristics of a geographical feature in terms of quantity and quality in nature according to its intended purpose. In addition, it contributes to describing the spatial data collected and analyzed by specialists and experts in this



field, then output it to the user in several different forms that serve the field for which it is used.

Sustainable development requires access to data, information, knowledge and understanding about the environment and natural resources. Often referred to as geographical or spatial data, the information is tied to a specific location. This one is an indispensable part of the available knowledge at modern science of Information and Communication Technology.

Therefore, one must consider available resources for collecting, managing, sharing and using geospatial data as a basis for sustainable development, hence the concept of Spatial Data Infrastructure (SDI) that puts an emphasis on coordination partnership and to deliver geographic information to decision-makers and public at large in an easy-to-use format. This kind application is increasingly of necessary, especially an inter-organizational environment which requires a high level of regional collaboration and in which all spatial data stakeholders (both users and producers) have to and utilize information cooperate and technologies in a cost-effective way (Ajmi et al., 2014).

#### 2. Methodology and Sources of the Study

The gathering of data is a crucial stage in this research project. Land plots and plans for each governorate were gathered, and after examining every layer of the governorate and building a spatial database (SQL server), work was done to construct a layer for each of the two types of data. Governorates that do not operate in the project's environment (SDI) are linked to work on the database SDE, and it is noted that the project environment operates on the ESRI environment. The data will be updated and transferred via an ETL BY FME model into the central database (SDI).

#### Applications that are depended upon:

- ✤ ArcGIS Desktop and catalog (ESRI).
- SQL Server Database (SDE).
- Spatial database Infrastructure (SDI).
- FME Desktop and Server.
- ✤ QGIS.
- SQLITE Database.

#### 3. Previous Studies

geographical The Arab library lacks comprehensive research on this topic, especially those related to the Kingdom of Saudi Arabia. There are a number of non-geographical scientific researches, including Ali (2015), Ajmi and et al. (2014), Alshehri (2011), Elghazali and Ibrahim (2023), Steiniger and Hunter (2012), Dragicevic (2004), The National Center for Spatial Informatics (NSDI) of the Ministry of Planning and Economic Development of the Arab Republic of Egypt, The National Geospatial Platform, Saudi Survey Authority, Geospatial portal Abu and European Union's Dhabi. geospatial platform.

Many conclusions from these studies highlight the significance of building Spatial Data Infrastructures data (SDI):

- Centralized storage, format standardization and access facilitation are essential prerequisites, to valorize spatial data in planning and establishing environmental programs and projects (Elghazali & Ibrahim, 2023).
- The development of Standardizing Spatial Data Infrastructures data (SDI) and its importance as a key resource in the development of the Nation. There is a lot of economic potential that is locked away in spatial data holdings and this potential is realized by making the data widely available through a SDI. Additionally, SDIs are contributing to sound decision-making, enhanced e-government applications, and location-based services (Ali, 2015).

#### 4. The Study Area

Al-Aflaj, Al-Hareeq, Al-Kharj, Al-Diriyah, Al-Dalam, Al-Dawadmi, Riyadh, Al-Rayn, Al-Zulfi, Al-Salil, Al-Ghat, Al-Quwayiyah, Al-Majma'ah, Al-Muzahmiyah, Thadiq, Huraymila, Hotat Bani Tamim, Rumah, Shaqraa, Darma, Wadi Al-Dawasir Afif. Marat. are the governorates that make up the study area. The study looks at building a central database (SDI) that will act as the primary data source for the remaining regions and governorates. The SDI will be housed in the Riyadh Governorate and receive data from the other governorates (Figure 1).



Figure 1. Location of the Study Area

#### 5. Objective of the Study

Establishing a central database is the objective of the research in order to improve data quality and proper maintenance, increase officials' and decision-makers' confidence in the geospatial data accuracy of within the governorates' central database, prevent projects from repeating and make use of previous project data within the various governorates, and integrate data between the governorates of the Riyadh region. Additionally, the study aims to save time and money by reducing the amount of time and money spent on replicating projects due to a lack of information on previous projects, improve the accuracy of the geospatial data used in the projects, follow-up on all strategic plans, and realize the country's vision.

#### 6. Inputs

Database analysis for the Riyadh region's governorates is among the most essential stages

of the project development process (SDI). Interviews with each governorate's database officer are being conducted in a variety of phases. The acquisition of databases from the governorate officer following the completion of the interviews constitutes the second phase. Data inventory, both spatial and non-spatial, is the third phase. Studying the reasoning in the databases that the governorates have provided and the current state of each tier is the fourth phase. A more thorough explanation of each step is provided below. **6.1.** Interviews with every governorate's database officer:

To interview the database officer for each governorate, the SDI project team splits up into governorates. As of right now, the following questions are part of the established questionnaire:

- What type of database does the governorate contain?
- Is there spatial or non-spatial data available?

- What kind of database (ESRI OR Open Source)?
- What kind of geographical projection is used to create a spatial database?
- What are the attributes tables' number, layer count, and database size? How many updates are made to the database per day?

### **6.2.** The process of collecting databases from the governorates designated representative:

All databases, both spatial and non-spatial, have been gathered up to this point. Official acknowledgement must be sent via letter or email with the databases attached. On how to get the additional layers and tables, negotiations take place between SDI project administrators and data officials in the governorates. In order for the project officials to have access to all layers and tables for every governorate, fresh data in the database was not provided to them prior to the start and operation of the SDI project. Additionally, official emails or letters containing the new data must accompany each of these revisions as documentation.

## 6.3. A list of databases, both geographical and non-geographic:

At this stage, spatial data and non-spatial data are collected for each governorate of the Riyadh region, and in the research, land parcel layers and plans were obtained for each governorate within the study location.

# 6.4. To examine the state of all strata at the moment and the value of the governorate-provided databases:

This step involves analyzing the current state of the tables and strata that have been received from the governorates. Following this analysis, a unified structure, or schema, of tables and strata is created for all of the tables and strata that have been received from the governorates and it is then applied to the strata that have been obtained from the governorates (land plots and plans) (Figure 2).

🗏 🧮 Search	General Editor T	racking XY	Coordinate System	Domain, Resolu	tion and Tolerance
🗄 🧮 Adaraeih	Fields Indexes	Subtypes	Feature Extent	Relationships	Representations
🗄 🧮 Afif					
🗉 🧰 Aflaj					
🗄 🧮 Aldalm		Field Name		Data Type	
🗉 🧮 Aldawadmi	OBJECTID			Object ID	
🕀 🧰 Alghat	REGIONCODE			Text	- '
🗄 🧮 Alhariq	REGION			Text	
🗄 🧮 Alkharaj	AMANACODE			Text	
🗉 🧮 Almajmaeuh	AMANA			Text	
🗉 🚞 Almuzahimih	MUNICIPALITYCOD	E		Text	
🗉 🚞 Alquayeih	MUNICIPALITY			Text	
🖃 🧮 Alriyadh	SUBMUNICIPALITY	CODE		Text	
🖃 间 Alriyadh.gdb	SUBMUNICIPALITY			Text	
parcels	DISTRICTCODE			Text	
🖾 plans	DISTRICT			Text	
🗉 🧮 Alriyn	SUBDISTRICTCODE			Text	
🗉 🧮 Alsalil	SUBDISTRICT			Text	
🗉 🧮 Alzulfaa	Click any field to see it	r properties			
🗄 🚞 Databae_SQL Server	Field Properties	a proper dea.			
🗄 🚞 Dharma					
🗄 🧮 Harimala	Alias		OBJECTID		
🗄 🧮 Hotat Bani Tamim					
🗄 🧰 maraat					
🕀 🧮 Ramah					
🕀 🧰 shaqra					
E C thadig				Im	port
🗄 🧰 Wadi Al-Dawasir	To add a same field as			Field Name and man	ما بام ال
خرائط وصور 🧮 🗉	To add a new field, ty the Data Type column				CICK IN
عربه وصور 💶 –			- may aren adre a		

**Figure 2.** Study of the Current Situation after Collecting Data from the Governorates of the Riyadh Region (Parcels and Plans)

### 7. Handling and Examination:

## 7.1. Governorate databases are established in identical layers:

After collecting and studying the current status of the databases collected from the

governorates of the Riyadh region, then comes the creation of unified layers, for all layers received from the governorates, which are plots of land and plans and will be explained as follows:

# 7.1.1. After the present state of the databases is assessed, identical layers should be established for every governorate

After officially receiving the databases from the governorates, a study is conducted for all the received databases, and the SDI project team begins sorting and classifying the layers and tables and studying each structure of each layer and table present in the governorates' databases. After that, unified layers are created that serve the work of each, Classes and tables in the governorates. In this research, a unified land plots and plans layer was created for all governorates of the Riyadh region.

# 7.1.2. The database officer in every governorate is presented with standardized layers:

Once the single layers are created to support the work of the provinces, a copy of the layers is requested by each governorate. All phases of the SDI project are officially documented, and data managers in the provinces are only contacted via letter or email.

## 7.1.3. Taking in and addressing any governorate observations:

The project officials officially receive and examine any notes that are delivered to the governorates via letters or emails regarding the layers (SDI).

## 7.1.4. Once the necessary changes have been completed, approvals from each governorate will be requested:

After receiving notes from the governorate asking for modifications, such as adding fields to specific classes, those notes are sent to that governorate after its completion. The governor's office requests that the amendments be approved and this process is documented via email or letters to the project officials (SDI). **7.1.5. For final approval, send a final draft of the governorates' final layer structure, or schema:** 

This is one of the latest stages in the creation of the standard layers when the governorates receive the standard layers' structure from SDI project officials once all other phases have been completed formally via letter or mail. The final form of the unified database structure is the slope's or discourses central idea.

### **7.2.** Creation of a cloud data center or data center with infrastructure:

### 7.2.1. Data center:

The physical location that contains the digital data of any organization or company is called a data center. It is a location that holds computers and related equipment as well as the computing infrastructure needed by information technology systems, including servers, data storage engines, and network equipment.

## 7.2.2. Data center service types include the following:

### 7.2.2.1. Local data centers:

These are completely owned data centers that are used by a corporation to hold vital information and important applications. The company also prepares the data centers, oversees daily operations, and buys and maintains equipment.

### **7.2.2.2. Data centers occupying a common storage:**

These are huge data centers that offer space for rent for storage of workstations, servers, and other computer hardware. Co-location infrastructure is typically offered for security and support.

### 7.2.2.3. Cloud data centers:

It is the leasing of space and infrastructure, which cloud service providers keep completely secure and compliant with big data centers, this infrastructure may be accessible using several services that offer more adaptability in terms of use or cost.

A regional data center will be established in this search due to the security and privacy of the data in every governorate, including the following:

## 7.2.2.3.1. The creation of a Riyadh-based local governorate data center:

To protect the privacy of the data, a regional data center with computers and servers will be constructed, with its main office located in the Governorate of Riyadh.

## 7.2.2.3.2. The creation of a single local area network:

It is related to computing devices, that exchange information among themselves and share resources, and which use a system of rules called communication protocols (IP) for the transmission of information via telecommunications (Figure 3).



**Figure 3.** Connecting Devices through the Network and Linking Them to the Data Center

#### 7.2.2.3.3. The central database (SDI) was established as SQL Server Database Enterprise (SDE):

In two stages, establish SQL Server Database Enterprise (SDE) to serve as the SDI's central database:

• SQL Server Database Enterprise and the database name (RGR\_SDI) (Figure 4).

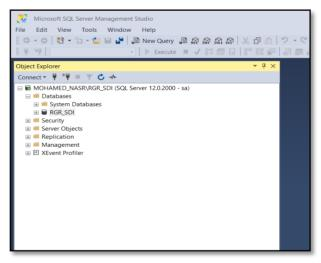


Figure 4. The Name of the Central Database within SQL Server Database Enterprise

• Utilizing an Enterprise Geo-database to establish the various layers, SDE initiates the SQL Server Database Enterprise (Figure 5).

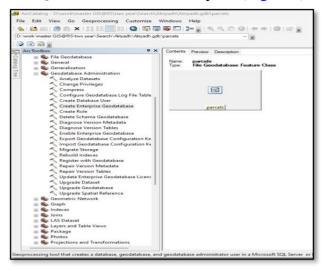


Figure 5. Activating SDE on the Central SQL Server Database Enterprise Database through Create Enterprise Geo Database

### 7.2.2.3.4. Creation of a dataset with final layers that complement each other:

The dataset was created under the name (Parcels\_plans\_RGRSDI) with the geographical location WGS84 (Figure 6).

🖃 🛄 sa.sde	_
RGR_SDI.DBO.Parcels_plans_RGRSDI	
RGR_SDI.DBO.Parcels	
RGR_SDI.DBO.Plans	
Figure ( The Name of the Detect and the	

Figure 6. The Name of the Dataset and the Layers

#### 7.2.2.3.5. Give each governorate a user name in the central database and grant it the ability to add, remove, and alter information:

Within the central database, a user name was established for every governorate, granting access to add, remove, and modify layers (Figures 7, 8).

tabase Connections az sde /RGR_501 DBO Parcels_plans_			○・○  3・□・監羅###Bhan Gang 急急急急急(※(2)の・ワ・ワ・  2  ・  #   ・				
Catalog Ree P	Contents Preview Description		Object Explorer	≠ # ×			
0 C E	Nama	Type	Connect · · · · · · · · · · · · · · · · · · ·				
Image: Section of the sectio	Control C	Stef Factor Class Stef Factor Class	El Yorke     El Conceller     El Co				
Bhagrasde     Bhagrasde     Bhagrasde     Wedi, ALDewsinsde     Wedi, ALDewsinsde     Work, ALDewsinsde	Add OX. Cancel	Apply	al Horigina Carlan Al Horigina Coletta Al Harat Al Fanah Al Hara Al Hara Al Hara				

Figure 7. Giving Additions, Changes, and Delete to Every Governorate in Riyadh

7.2.2.3.6. Proceed with Registering the Chosen Objects without Allowing the Editors to be Moved Off-base:

There are two types of Register the selected objects:

• Type I: Register the selected objects with the

Figure 8: User Names of Each Governorate of Riyadh

option to move editors to base; it's going from Default version to Base table directly.

• **Type II:** Register the selected objects without the option to move editors to the base, some tools should be used to move data from Default version to Base table, which is the type used in the search (SDI).

Alryn.sde Alsalil.sde Alzulfaa.sde	Register As Versioned	×
💭 Dharma.sde 💭 Harimala.sde 💭 Hotat_Bani_Tamim.sde	Register the selected objects with the option to move edits to base.	OK Cancel
₩ maraat.sde	nn RGRSDI	Cancer

Figure 9. Register the Selected Objects without the Option to Move Edits to Base

7.2.2.3.7. Creation of a Protected Version of The Central Data Review Database for Every Governorate Before It Is Made Available to the Other Governorates: central database: public, protected, and private. Each governorate in the Riyadh has a version designated as protected, and the default one was changed from public to protect (Figure 10).

There are three main version types in the

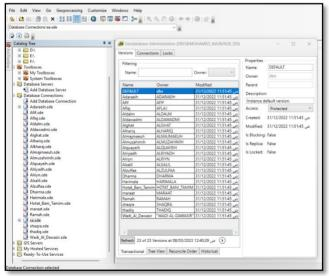


Figure 10. Creating a Version Protected for Every Governorate and Changing the Default Version from Public to Protected

## 7.2.2.3.8. For Datasets with Complementary Layers, Enable Editor Tracking:

The activation of the Enable Editor Tracking

helps the dataset with the standard layers to determine the date and time when the modification will begin and the end of each database conservative (Figures 11, 12).

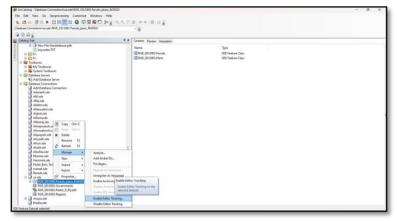


Figure 11. Enable Editor Tracking on Datasets with Standard Layers

(1 • 10 • 10 10 0.0 × 2000000m Λοματα (200000 1000 1020 μ = 0.0000 1020 μ = 0.0000 1020 μ = 0.000 10000 1020 μ = 0.000 1000000					Education in 1971		h de v a	100.001.00.0			
Image: Section 2000 (Section 2000)         Image: Section 2000 (Section 2000)         Image: Section 2000 (Section 2000)           Image: Section 2000 (Section 2000)         Image: Section 2000 (Section 2000)         Image: Section 2000 (Section 2000)           Image: Section 2000 (Section 2000)         Image: Section 2000 (Section 2000)         Image: Section 2000 (Section 2000)           Image: Section 2000 (Section 2000)         Image: Section 2000 (Section 2000)         Image: Section 2000 (Section 2000)           Image: Section 2000 (Section 2000)         Image: Section 2000 (Section 2000)         Image: Section 2000 (Section 2000)           Image: Section 2000 (Section 2000)         Image: Section 2000 (Section 2000)         Image: Section 2000 (Section 2000)           Image: Section 2000 (Section 2000)         Image: Section 2000 (Section 2000)         Image: Section 2000 (Section 2000)		Carl and the second second		N 10 A 10 W 2	Lotter. F. S. C.	0.945.0013.3	中華とう	(1) (1) (2) (1) 3			_
B         20.0001/0000 mm 2000000000000000000000000000000			4 ×								
B         B	: 🗐 🥹 🖉 🔄										
B         B         COUNTY         List of DID State         Did Stat	a Layers						. *				
							-0				
Image: Section 2010	B B RGR SDLD	O.Parcels plans, RGR	SDI				the is				
AN Δ = 0 = 0 0 0 0 0 x 3 = 0 = 0 0 0 0 0 x 2 = 0 = 0 0 0 0 0 x 2 = 0 = 0 0 0 0 0 x 2 = 0 = 0 0 0 0 0 0 0 0 0 0 0 0 0 0 0 0	E RGR SC	LDGO.Plans	2022			4.0	1 13				
B8						1.1	*				
B8						13.4	×				
ace 								<i>e</i>			
ace 							· · · ·	14			
B8											
B8											
h - 10 - 10 0 0 0 0 μ - 10 - 10 0 0 0 0 0 0 0 0 0 0 0 0 0 0 0											
k + (0, - (0, 0) ≥ φ × (2, 2) φ × − (2,											
h - 10 - 10 0 0 0 0 μ - 10 - 10 0 0 0 0 0 0 0 0 0 0 0 0 0 0 0											
No - 20 - 10 (2 0 0 π − - 20 - 10 (2 0 0 π) × 2 2002020π - 20040 000000 120 μ − 200400 2007 120 μ − 200400 10000 122 μ − 2004 10000 10000 10000 10000 10000							1.4				
40    2    2    2    2    2    2    2											
Ale ] - 10 - 10 - 10 - 10 - 10 - 10 - 10 - 1											
δέκ ]- <sup>1</sup> <sup></sup>											
(1 • 10 • 10 10 0.0 × 2000000m Λοματα (200000 1000 1020 μ = 0.0000 1020 μ = 0.0000 1020 μ = 0.000 10000 1020 μ = 0.000 1000000											
04,00,000/heis VLNNN CRATE_SINN CRATE_SINN LAST_EDITE_HIN LAST_EDITE_SINN LAST_EDITE_SINN AND AND AND AND AND AND AND AND AND A				ааран ———							
04,00.080,74m 「PUNBS」(ERATID_SHE】(ERATID_SATE】 LAST_DIFTE_FEEL LAST_DIFTE_SATE メリコー メリコー メリコー メリコー メリコー メリコー メリコー メリカー メリ メリ メリ メリカー メリ メリ メリ メリ メリ メリ メリ メリ メリ メリ	able		p	Bale#				•.			
PLANKO         CHEATED_SERF         CHEATED_DATE         LAST_GOTED_DATE         LAST_GOTED_DATE         LAST_GOTED_DATE         SHAPL'S SHAPL'S SHAPLSTLengthD         SHAPLSTLengthD           #4,.jm         AQAALEH         010102221 1122:39         AQAALEH         01010221 1122:39         AQAALEH         010102221 1122:39         AQAALEH         01010221 1122:39         AQAALEH         010102221 1122:39         AQAALEH         01010221 1122:39         0101021         0101021         0101021         0101021         0101021         0101021         0101021         0101021         0101021         0101021         0101021         0		₫ x	a a	ааран ——				•.			
مريو (ADARAEN 01012023 11.22 14, مر 2013 11.22 14, مر 2010 11.22 14, م		-∉ ×	p	аа¦ен ——							
	GR, SDI.DEO, Plans				LAST POTTO DATE				Staff STreenth'		•
	GR, SOLDBOLPlans	CREATED_USER	CREATED_DATE	LAST_EDITID_USER			SHAPE .	SHAFE.STArea()			•
	GR, SOLDEO, Plans	CREATED_USER	CREATED_DATE	LAST_EDITED_USER	01/01/2023 11:22:39	فرصه	SHAPE *	SHAPE_STArea() 0.050002	0.007385		•
		CREATED_USER	CREATED_DATE	LAST_EXTED_USER ADARAEM ADARAEM	01/01/2023 11:22:39 ,= 01/01/2023 11:22:39 ,=	فري. فريب	SHAPE* Polyon Polyon	SRAPE_STArea() 0.080002 0.080358	0.007385 0.087255		•
		CREATED_USER ADARAEH ADARAEH ADARAEH	E CREATED_DATE 0/01/2023 11.22.39= 0/01/2023 11.22.39= 0/01/2023 11.22.39=	LAST_EERTED_USER ADARAEM ADARAEM ADARAEM	01/01/2023 11:22:39 ,= 01/01/2023 11:22:39 ,= 01/01/2023 11:22:39 ,=	فري. فريبه فريبه	SBAPE * Phygon Polygon Phygon	SRAPE_STArea() 0.080002 0.080358	0.007305 0.087255 0.004648		•
		CREATED_USER ADARAEN ADARAEN ADARAEN ADARAEN	E CREATED_DATE 01/01/2023 11.22.39 01/01/2023 11.22.39 01/01/2023 11.22.39 01/01/2023 11.22.39	LAST_EERTED_USER ADARAEM ADARAEM ADARAEM	01/01/2023 11:22:39 ,# 01/01/2023 11:22:39 ,# 01/01/2023 11:22:39 ,# 01/01/2023 11:22:39 ,#	قرمیا تریپ قرمیا	SHAPE* Polygon Polygon Polygon Polygon	SRAPE_STArea() 0.080002 0.080358	0.007305 0.087255 0.004640 0.004304		•
177 ADARAEM 0101/2023 11:22:39 , ADARAEM 01:0102023 11:22:39 , ADARAEM 01:0102023 11:22:39 , ADARAEM 0:0101/0223 11:22:39 , ADARAEM 0:0101/022 11:22:39 , ADARAEM 0:0101/02 ADARAEM 0:0101/02 ADARAEM 0:01000 0:01000 0:01000 0:01000 0:0100000000	PLANNO           AL USA           219           225           167	CREATED_USER ADARAEH ADARAEH ADARAEH ADARAEH ADARAEH	CREATED_DATE 0101/2023 11.22.39 0101/2023 11.22.39 0101/2023 11.22.39 0101/2023 11.22.39 0101/2023 11.22.39	LAST_EDITED_USER ADARAEM ADARAEM ADARAEM ADARAEM ADARAEM	01.01/2023 11.22.39 ,# 01.01/2023 11.22.39 ,# 01.01/2023 11.22.39 ,# 01.01/2023 11.22.39 ,# 01.01/2023 11.22.39 ,#	الريب الريب الريب الريب	SHAPE* Polygon Polygon Polygon Polygon Polygon	SRAPE_STArea() 0.080002 0.080358	0.007305 0.087255 0.004646 0.004304 0.001162		•
117         ΔΔΑΑΕΗ         0101021 1122 19 μ         ΔΔΑΑΕΗ         01010211 1122 19 μ         φ μ         Polgen         6         6.01102           215         ΑΔΑΑΕΗ         0101022 1122 19 μ         φ μ         Polgen         6         6.001002		CREATED_USER ADARAEH ADARAEH ADARAEH ADARAEH ADARAEH ADARAEH	CINEATED_DATE 010010223 11:22:39 010010223 11:22:39 010010223 11:22:39 010010223 11:22:39 010010223 11:22:39	LAST_EXTED_USER ADARACH ADARACH ADARACH ADARACH ADARACH ADARACH ADARACH ADARACH	01010023 1122 39 01010023 1122 39 01010023 1122 39 01010023 1122 39 01010023 1122 39 01010023 1122 39 01010023 1122 39	لاری تریت تریت تریت تریت	SHAPE * Polygon Polygon Polygon Polygon Polygon	SHAPE_STArea() 0.000022 0.000039 0.000039 0.00001 0 0 0 0 0 0 0	0.007365 0.067255 0.004446 0.004364 0.001362 0.001362 0.001362		•
177         JULABARU         1010/0221 11223 μ         JULABARU         0010/0221 11233 μ         φμ         Polygen         0         6         0.01012           211         JULABARU         1010/0221 11233 μ         φμ.         Polygen         0         6         0.01012           2121         JULABARU         1010/0221 11233 μ         φμ.         Polygen         0         6         0.01012           2121         JULABARU         1010/0221 11233 μ         φμ.         Polygen         0         6         0.01014           2121         JULABARU         1010/0221 11233 μ         φμ.         Polygen         0         0         0.0114           2121         JULABARU         1010/0221 11233 μ         φμ.         Polygen         0         0         0.0114           2121         JULABARU         1010/0221 11233 μ         φμ.         Polygen         0         0.00174		CREATED_USER ADJRACH ADJRACH ADJRACH ADJRACH ADJRACH ADJRACH ADJRACH	CIRATED_DATE 84.01/2023 11.22.39 J 64.01/2023 11.22.39 J 64.01/2023 11.22.39 J 64.01/2023 11.22.39 J 64.01/2023 11.22.39 J 64.01/2023 11.22.39 J	LAST_ERTED_USER ADARAEM ADARAEM ADARAEM ADARAEM ADARAEM ADARAEM ADARAEM	01010223 11.22.39 ,= 01010223 11.22.39 ,= 01010223 11.22.39 ,= 01010223 11.22.39 ,= 01010223 11.22.39 ,= 01010223 11.22.39 ,= 01010223 11.22.39 ,=	کری کری کری کری کری کری	SHAPE * Polygon Polygon Polygon Polygon Polygon	SKAPE_STArea() 0.000032 0.00001 0.00001 0 0.00001 0 0.00003	0.007385 0.057255 0.004466 0.004384 0.001952 0.001952 0.002000 0.007114		•
107 AGARAF 101002011223 μ AGARAF 10100201223 μ μ A 10100211223 μ μ A 101002     10102011223 μ AGARAF 101002011223 μ μ AGARAF 10100201223 μ μ A 10100     101020111223 μ AGARAF 101002011223 μ μ A 10100     101020111223 μ AGARAF 10100201223 μ μ A 10100     10102011123 μ I01020111223 μ μ AGARAF 10100201223 μ μ A 10100     10102011123 μ I0102011123 μ I0102011223 μ μ A 10100     10102011123 μ I0102011123 μ I0102011223 μ μ A 10100     10102011123 μ I0102011123 μ I010201123 μ μ A 10100     10102011123 μ I0102011123 μ I010201123 μ μ A 10100     10102011123 μ I0102011123 μ I010201123 μ μ A 10100     10100111123 μ I0102011123 μ I010201123 μ μ A 10100     1010011123 μ I0102011123 μ I01001     1010011123 μ I0100     10100111123 μ I010011123 μ I0100     1010011123 μ I01001     101001     101001     101001     101001     101001     101001     10100     10100     10100     10100     10100     10100     10100     10100     10100     10100     10100     10100     1010     10100     101		CREATED DSER ADARACH ADARACH ADARACH ADARACH ADARACH ADARACH ADARACH ADARACH ADARACH	CINEATED_DATE 040102023 11:22:39 == 040102023 11:22:39 == 040102023 11:22:39 == 040102023 11:22:39 == 040102023 11:22:39 == 040102023 11:22:39 == 040102023 11:22:39 ==	LAST_EXTED_USER ADARAEM ADARAEM ADARAEM ADARAEM ADARAEM ADARAEM ADARAEM ADARAEM	01010023 1122 39 01010023 1122 39	الرب الرب الرب الرب الرب الرب	SBAFE* Polygan Polygan Polygan Polygan Polygan Polygan	5%APC.5TArrea() 0.000022 0.000359 0.00001 0 0 0 0 0 0.000005 0.000005 0.000159	0.007385 0.007385 0.004646 0.004384 0.001182 0.001182 0.001182 0.001182 0.001182		•
OT         Lokada         Description         2.5 μ / Lokada         Description         2.5 μ / Lokada         Description         Entropy         1         Entropy           PM         Lokada         Description         Lokada         Description         Lokada         Description		CREATED_DEER ADARACH ADARACH ADARACH ADARACH ADARACH ADARACH ADARACH ADARACH ADARACH ADARACH ADARACH	CIRCATED_DATE SIGURATED_DATE SIGURATION	LAST_EXTED USER ADARAEH ADARAEH ADARAEH ADARAEH ADARAEH ADARAEH ADARAEH ADARAEH ADARAEH	01010023 1122 39 01010023 1122 39	الرب الرب الرب الرب الرب الرب	SHAPT * Pelygen Pelygen Pelygen Pelygen Pelygen Pelygen	SHAPE_STArea() 0.000022 0.000012 0.00001 0 0.00001 0.00001 0.00001 0.00001 0.00001 0.00001 0.00001 0.00001 0.00001 0.00001 0.00001 0.000001 0.0000000 0.00000 0.00000000	0 007385 0 807385 0 004584 0 004384 0 004384 0 007114 0 002714 0 002714 0 002714		
Off         Column         Social and the second to the second tot the se		CHEATID_USER ADJRACH ADJRACH ADJRACH ADJRACH ADJRACH ADJRACH ADJRACH ADJRACH ADJRACH ADJRACH ADJRACH ADJRACH	CINEATED_DATE 040102023 11:22:39 = 040102023 11:22:39 = 040102000000000000000000000000000000000	LAST_EXTED USER ADARAEM ADARAEM ADARAEM ADARAEM ADARAEM ADARAEM ADARAEM ADARAEM ADARAEM ADARAEM	01010023 1122 39	الرب الرب الرب الرب الرب الرب الرب	SHAPE * Pelygan Pelygan Pelygan Pelygan Pelygan Pelygan Pelygan	SNAPE_STArea() 0.000022 0.000056 0.000056 0.000056 0.000056 0.0000556 0.0000556	6 007365 6 087255 6 00456 0 004304 0 004304 0 000304 0 007114 0 000005 6 001122 6 123883		
OT         Lokada         Description         2.5 μ / Lokada         Description         2.5 μ / Lokada         Description         Entropy         1         Entropy           PM         Lokada         Description         Lokada         Description         Lokada         Description		CHATELOSH ADARAEH ADARAEH ADARAEH ADARAEH ADARAEH ADARAEH ADARAEH ADARAEH ADARAEH ADARAEH ADARAEH ADARAEH ADARAEH	E CREATED_DATE (540/0202) 11:22:39 J 610/0202) 11:22:30 J 610/0	LAST_ERTED_USER ADARAEM ADARAEM ADARAEM ADARAEM ADARAEM ADARAEM ADARAEM ADARAEM ADARAEM ADARAEM ADARAEM ADARAEM	01010023 11.22.39	الرب الرب الرب الرب الرب الرب الرب الرب	SHAPE* Polygan Polygan Polygan Polygan Polygan Polygan Polygan Polygan	SHAFE.STAres) 0.00001 0.00001 0.00001 0.00003 0.00003 0.000159 0.000122 0.000122 0.000122	0 007365 0 067255 0 004460 0 001322 0 002006 0 002714 0 001322 0 002714 0 000132 0 00132 0 00132 0 00132 0 000156 0 00132		•
	PLANNO	CREATED_USER	CREATED_DATE	LAST_EXTED_USER ADARAEM ADARAEM	01/01/2023 11:22:39 ,= 01/01/2023 11:22:39 ,=	فري. فريب	SHAPE* Polyon Polyon	SRAPE_STArea() 0.080002 0.080358	0.007385 0.087255		-
	+ 00 + 00 Plans PLAND AJ UP 219 225	CREATED_USER ADARAEH ADARAEH ADARAEH	E CREATED_DATE 0/01/2023 11.22.39= 0/01/2023 11.22.39= 0/01/2023 11.22.39=	LAST_EERTED_USER ADARAEM ADARAEM ADARAEM	01/01/2023 11:22:39 ,= 01/01/2023 11:22:39 ,= 01/01/2023 11:22:39 ,=	فري. فريبه فريبه	SBAPE * Phygon Polygon Phygon	SRAPE_STArea() 0.080002 0.080358	0.007305 0.087255 0.004648		9
		CREATED_USER ADARAEN ADARAEN ADARAEN ADARAEN	E CREATED_DATE 01/01/2023 11.22.39 01/01/2023 11.22.39 01/01/2023 11.22.39 01/01/2023 11.22.39	LAST_EERTED_USER ADARAEM ADARAEM ADARAEM	01/01/2023 11:22:39 ,# 01/01/2023 11:22:39 ,# 01/01/2023 11:22:39 ,# 01/01/2023 11:22:39 ,#	قرمیا تریپ قرمیا	SHAPE* Polygon Polygon Polygon Polygon	SRAPE_STArea() 0.080002 0.080358	0.007305 0.087255 0.004640 0.004304		3
177 ADARAEM 01010203112239 ب ADARAEM 01010203112239 ب مر Polygen 0 0.001682	+ 100 + 100 Fig. PLANNO A <sub>2</sub> upp 219 215 107	CREATED_USER ADARAEH ADARAEH ADARAEH ADARAEH ADARAEH	CREATED_DATE 0101/2023 11.22.39 0101/2023 11.22.39 0101/2023 11.22.39 0101/2023 11.22.39 0101/2023 11.22.39	LAST_EDITED_USER ADARAEM ADARAEM ADARAEM ADARAEM ADARAEM	01.01/2023 11.22.39 ,# 01.01/2023 11.22.39 ,# 01.01/2023 11.22.39 ,# 01.01/2023 11.22.39 ,# 01.01/2023 11.22.39 ,#	الريب الريب الريب الريب	SHAPE* Polygon Polygon Polygon Polygon Polygon	SRAPE_STArea() 0.080002 0.080358	0.007305 0.087255 0.004646 0.004304 0.001162		
1077 ACAA454H 810010201 12235 ADAA645H 81001023 112235 いース Physion 8 0311152 2159 ACAA454H 910010201 112235		CREATED_USER ADARAEH ADARAEH ADARAEH ADARAEH ADARAEH	CINEATED_DATE 010010223 11:22:39 010010223 11:22:39 010010223 11:22:39 010010223 11:22:39 010010223 11:22:39	LAST_EXTED_USER ADARACH ADARACH ADARACH ADARACH ADARACH ADARACH ADARACH ADARACH	01.01/2023 11.22.39 ,# 01.01/2023 11.22.39 ,# 01.01/2023 11.22.39 ,# 01.01/2023 11.22.39 ,# 01.01/2023 11.22.39 ,#	الريب الريب الريب الريب	SHAPE* Polygon Polygon Polygon Polygon Polygon	SRAPE_STArea() 0.080002 0.080358	0.007305 0.087255 0.004646 0.004304 0.001162		•
ΚΤΤ         ΑΔΙΑΘΔΕΗ         ΚΙΟΠ2023 1122 30 μ         ΑΔΙΑΘΔΕΗ         ΚΙΟΠ2023 1122 30 μ         Φμ         Ρόχμα         6         6.001002           215         ΑΔΙΑΘΔΕΗ         ΚΙΟΠ2023 1122 30 μ         ΚΟΙ         ΚΟΙ <td></td> <td>CREATED_USER ADARAEH ADARAEH ADARAEH ADARAEH ADARAEH ADARAEH</td> <td>CINEATED_DATE 010010223 11:22:39 010010223 11:22:39 010010223 11:22:39 010010223 11:22:39 010010223 11:22:39</td> <td>LAST_EXTED_USER ADARACH ADARACH ADARACH ADARACH ADARACH ADARACH ADARACH ADARACH</td> <td>01010023 1122 39 01010023 1122 39 01010023 1122 39 01010023 1122 39 01010023 1122 39 01010023 1122 39 01010023 1122 39</td> <td>لاری تریت تریت تریت تریت</td> <td>SHAPE * Polygon Polygon Polygon Polygon Polygon</td> <td>SHAPE_STArea() 0.000022 0.000039 0.000039 0.00001 0 0 0 0 0 0 0</td> <td>0.007365 0.067255 0.004440 0.004304 0.001362 0.001362</td> <td></td> <td></td>		CREATED_USER ADARAEH ADARAEH ADARAEH ADARAEH ADARAEH ADARAEH	CINEATED_DATE 010010223 11:22:39 010010223 11:22:39 010010223 11:22:39 010010223 11:22:39 010010223 11:22:39	LAST_EXTED_USER ADARACH ADARACH ADARACH ADARACH ADARACH ADARACH ADARACH ADARACH	01010023 1122 39 01010023 1122 39 01010023 1122 39 01010023 1122 39 01010023 1122 39 01010023 1122 39 01010023 1122 39	لاری تریت تریت تریت تریت	SHAPE * Polygon Polygon Polygon Polygon Polygon	SHAPE_STArea() 0.000022 0.000039 0.000039 0.00001 0 0 0 0 0 0 0	0.007365 0.067255 0.004440 0.004304 0.001362 0.001362		
101         Δλαλλάμι         1000/020 11 22:3 μ         Δλαλλάμι         1000/020 11 22:3 μ         φφ.         Apple         0         6.00000           215         Δλαλλάμι         1000/020 11 22:3 μ         Δλαλλάμι         1000/020 11 22:3 μ         φφ.         Apple         0         6.00000           215         Δλαλλάμι         1000/020 11 22:3 μ         φφ.         Apple         0         6.00000           210         Δλαλλάμι         1000/020 11 22:3 μ         φφ.         Apple         0         6.00000           210         Δλαλλάμι         1000/020 11 22:3 μ         φφ.         Apple         0         6.00000           210         Δλαλλάμι         1000/020 11 22:3 μ         φφ.         Apple         0         6.00000         6.00000	(0) - 100 Plans     (0) - 100     (0) Plans     (0) P	CREATED_USER ADJRACH ADJRACH ADJRACH ADJRACH ADJRACH ADJRACH ADJRACH	CIRATED_DATE 84.01/2023 11.22.39 J 64.01/2023 11.22.39 J 64.01/2023 11.22.39 J 64.01/2023 11.22.39 J 64.01/2023 11.22.39 J 64.01/2023 11.22.39 J	LAST_ERTED_USER ADARAEM ADARAEM ADARAEM ADARAEM ADARAEM ADARAEM ADARAEM	01010223 11.22.39 ,= 01010223 11.22.39 ,= 01010223 11.22.39 ,= 01010223 11.22.39 ,= 01010223 11.22.39 ,= 01010223 11.22.39 ,= 01010223 11.22.39 ,=	کری کری کری کری کری کری	SHAPE * Polygon Polygon Polygon Polygon Polygon	SKAPE_STArea() 0.000032 0.00001 0.00001 0 0.00001 0 0 0.00003	0.007385 0.057255 0.004466 0.004384 0.001952 0.001952 0.002000 0.007114		
(17)         AddAdd         (10010201 11:223)→         AddAdd         (10010201 11:223)→         (4)	+ 100 + 100 00 minutes R_SOLDEO.Plans PLANIO 4/, une 229 225 177 225 177 225 225 225 225 225 225 225 2	CREATED DSER ADARACH ADARACH ADARACH ADARACH ADARACH ADARACH ADARACH ADARACH ADARACH	CINEATED_DATE 040102023 11:22:39 == 040102023 11:22:39 == 040102023 11:22:39 == 040102023 11:22:39 == 040102023 11:22:39 == 040102023 11:22:39 == 040102023 11:22:39 ==	LAST_EXTED_USER ADARAEM ADARAEM ADARAEM ADARAEM ADARAEM ADARAEM ADARAEM ADARAEM	01010023 1122 39 01010023 1122 39	الرب الرب الرب الرب الرب الرب	SBAFE* Polygan Polygan Polygan Polygan Polygan Polygan	58APE.STArea() 8.060002 8.080358 9.080051 9.080058 0.0 0 0 0 0.000005 8.000159	0.007385 0.007385 0.004646 0.004384 0.001182 0.001182 0.001182 0.001182 0.001182		
OT         Lokada         Decision 222 × μ         Lokada         Decision 222 × μ         μ <sup>-1</sup> Weign         1         Detici           P1         Lokada         Decision 222 × μ         μ <sup>-1</sup> Weign         1         Detic           P1         Lokada         Decision 222 × μ         μ <sup>-1</sup> Weign         1         Detic           P1         Lokada         Decision 222 × μ         μ <sup>-1</sup> Weign         1         Detic           P1         Lokada         Decision 222 × μ         John         Weign         1         Detic           P1         Lokada         Decision 222 × μ         John         Meign         Decision 222 × μ         Negative         1         Decision 222 × μ           P1         Lokada         Decision 222 × μ         μ <sup>-1</sup> Weign         1         Decision 222 × μ         Negative         Decision 222 × μ         Negati	PLANNO           Alg. SOLDBOL Plans           PLANNO           Alg. SILP           275           177           275           225           177           215           222           241           281	CREATED_DEER ADARACH ADARACH ADARACH ADARACH ADARACH ADARACH ADARACH ADARACH ADARACH ADARACH ADARACH	CIRCATED_DATE SIGURATED_DATE SIGURATION	LAST_EXTED USER ADARAEH ADARAEH ADARAEH ADARAEH ADARAEH ADARAEH ADARAEH ADARAEH ADARAEH	01010023 1122 39 01010023 1122 39	الرب الرب الرب الرب الرب الرب	SHAPT * Pelygan Pelygan Pelygan Pelygan Pelygan	SHAPE_STArea() 0.000025 0.000015 0.00001 0 0.00001 0.00001 0.00001 0.00001 0.00001 0.00001 0.00001 0.00001 0.00001 0.00001 0.00001 0.000001 0.0000000 0.00000 0.00000000	0 007385 0 807385 0 004584 0 004384 0 004384 0 007114 0 002714 0 002714 0 002714		3
Optimization         Control 19:25 ar / Control 19:25 ar / Control 19:25 ar / ar / Negar / 1         Lense           Discretion         Second 19:25 ar / Control 19:25 ar / ar / Negar / 1         Lense           Discretion         Second 19:25 ar / ar	+ 100 + 100 PLANIC PL	CHEATID_USER ADJRACH ADJRACH ADJRACH ADJRACH ADJRACH ADJRACH ADJRACH ADJRACH ADJRACH ADJRACH ADJRACH ADJRACH	CINEATED_DATE 040102023 11:22:39 = 040102023 11:22:39 = 040102000000000000000000000000000000000	LAST_EXTED USER ADARAEM ADARAEM ADARAEM ADARAEM ADARAEM ADARAEM ADARAEM ADARAEM ADARAEM ADARAEM	01010023 1122 39	الرب الرب الرب الرب الرب الرب الرب	SHAPE * Pelygan Pelygan Pelygan Pelygan Pelygan Pelygan Pelygan	SNAPE_STArea() 0.000022 0.000056 0.000056 0.000056 0.000056 0.0000556 0.0000556	6 007365 6 087255 6 00456 0 004304 0 004304 0 000304 0 000304 0 000714 0 000005 6 0001312 6 123883		
OT         AcAdem         EXPORT         Solution         Device         Device <thdevice< th="">         Device         <thdevice< th=""> <thdevice< th=""> <thdevice< th=""></thdevice<></thdevice<></thdevice<></thdevice<>		CHATELOSH ADARAEH ADARAEH ADARAEH ADARAEH ADARAEH ADARAEH ADARAEH ADARAEH ADARAEH ADARAEH ADARAEH ADARAEH ADARAEH	E CREATED_DATE (540/0202) 11:22:39 J 610/0202) 11:22:30 J 610/0	LAST_ERTED_USER ADARAEM ADARAEM ADARAEM ADARAEM ADARAEM ADARAEM ADARAEM ADARAEM ADARAEM ADARAEM ADARAEM ADARAEM	01010023 11.22.39	الرب الرب الرب الرب الرب الرب الرب الرب	SHAPE* Polygan Polygan Polygan Polygan Polygan Polygan Polygan Polygan	SHAFE.STAres) 0.00001 0.00001 0.00001 0.00003 0.00003 0.000159 0.000122 0.000122 0.000122	0 007365 0 067255 0 004460 0 001322 0 002006 0 002714 0 001322 0 002714 0 000132 0 00132 0 00132 0 00132 0 000156 0 00132		3

Figure 12. Creation of the Enable Editor Tracking Fields

### 7.2.2.3.9. Creation of a Mass Dataset in the Database for the Center of the Visual Display:

Mosaic Dataset was created within the central database (Raster\_R\_Riyadh) to display space-

based viewers for the governorates of the Riyadh region, and to build a unified source of spacebased mirrors from the central database (SDI) knowing that the source of viewers is Landsat 9 (Figure 13).

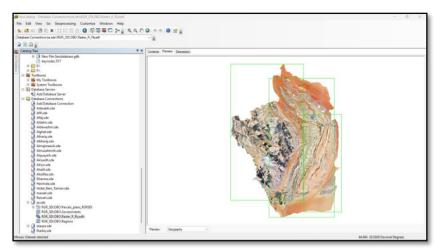


Figure 13. Creation of the Raster\_R\_Riyadh Dataset inside the Database

### 8. Conclusion and Discussion:

## **8.1**. Every governorate has enabled and is running the link to the central database (SDI):

To activate the link via the SDI database, perform the following:

A. Go to the SDI project to ensure that the link is implemented correctly and that the data is correct. B. The SDI project managers start visiting the governorates, where they meet with the database officers and start the link process via the arc catalog (Figure 14).

tabase Connections Afryadh ade	-				
Catalog Tree	# X Contents Put	view Description			
C-Uters/innohamed nas/.DneDrive1.Desistop     C-Uters/innohamed nas/.DneDrive1.Desistop     C-Uters/innohamed nas/.DneDrive1.Desistop     C-Uters/innohamed     C-Uters/inn	Name Birge, sol. Brge, sol.	080.Parcels_plans_RGRS 080.Governments 080.Raster_R_Riyadh 080.Regions	DI	Type SDE Feature Dataset SDE Feature Class Mosaic Dataset SDE Feature Class	
Database Servers	Database Connection			×	
Add Database Server					
E Connections	Database Platform:	SQL Server			
Add Database Connection     Adaraeth.sde     Adaraeth.sde     Adaraeth.sde     Adaraeth.sde     Adaj.sde	Instance:	HOHAMED_NAGE	WGR_SDI		
Aldalm.sde					
Aldawadmi.sde					
Alghatisde	Authentication Type	Database authen	toston		
Alkharaj.sde		Liser come:	Altreach		
Almaimaeuh.sde		User name:			
Almuzahimih sde		Password:			
Alguayeih.sde		Cave user nam	e and password		
🗉 🛄 Alriyadh.sde					
Alriyn.sde	Database:	RGR_SDI			
Alsail.sde					
Alzulfaa.sde	About Database Conr	-	( x	Carcel	
Dharma.sde	MANULUS AND COM		OK	Cancel	
Harimala.sde					
maraat.sde					
Ramah.sde					
(i) asste					
5 shaora sde					
thedia.sde					
Wadi Al Dawasir.sde					

Figure 14. The Link from Riyadh Governorate to the Central Database (SDI)

C. Assign each governorate's database management responsibilities to the central database (SDI) and teach it to process data correctly:

Each governorate's database is turned over to the central database, which receives training to work on it and its version, following the establishment of a link to the SDI database and the accurate certification of the governorate data by two authorities. The SDI project has already benefited from an explanation and application of the various versions. Following the completion of the central database link for each governorate, this is the project's last stage (Figure 15).

Database Connections\Wadi_Al_Dawasir.sde	~ .		
Catalog Tree	K Contents Preview Description		
18 🛅 D:\	Name	Type	
0 🗃 🔛 E\	BIRGR_SDLDBO.Parcels_plans_RGRSDI	SDE Feature Dataset	
🛞 🚞 F().	RGR_SDLDBO.Governments	SDE Feature Class	
Toolboxes     My Toolboxes			
My Icolbaxes     System Toolbaxes	RGR_SDI.DBO.Raster_R_Riyadh	Mosaic Dataset	
System Toolboxes     Database Servers	B RGR_SDLDBO.Regions	SDE Feature Class	
Add Database Servers			
Database Connections			
Add Database Connection			
Adaraeih.sde			
Aff.sde			
Aflai.sde			
Aldalm.sde			
Aldawadmi.sde			
Alghat.sde			
Alharig.sde			
Alkharaj.sde			
🗉 🧊 Almaimaeuh.sde			
🗉 🧻 Almuzahimih.sde			
Alguaveih.sde			
Alriyadh.sde			
Alriyn.sde			
🗈 🛄 Alsalil.sde			
🗈 🛄 Alzulfaa.sde			
🗉 🛄 Dharma.sde			
🗉 🛄 Harimala.sde			
🗉 🛄 Hotat_Bani_Tamim.sde			
🗉 🛄 maraat.sde			
🗉 🛄 Ramah.sde			
🗈 🛄 sa.sde			
🗉 🛄 shaqra.sde			
🗉 💭 thadiq.sde			
🗉 🛄 Wadi_Al_Dawasir.sde			
GIS Servers			
My Hosted Services     Ready-To-Use Services			

Figure 15. Completion of the Link between the Governorates of Riyadh

#### 8.2. The Riyadh Region:

The governorates that do not have an ESRI workplace have the data integrated into them. The Al-Kurj governorate's use of QGIS as an open workplace was linked to the analysis of all governorates in Riyadh.

How to integrate Al-Kurj Governorate with other governorates:

A. The creation of the Model ETL BY FME Desk,

which reads data from the governorate of Al-Kurj (SQLIT) database and writes it into the central database (SDI), was necessary for the ESI environmental reserves in order to transfer data to the central database (SDI). The Model serves as a data reader and applies the central database's structure, reading fields from the database. The central database is where the data (SQLIT) is entered and the mapping fields are completed (SDI) (Figure 16).

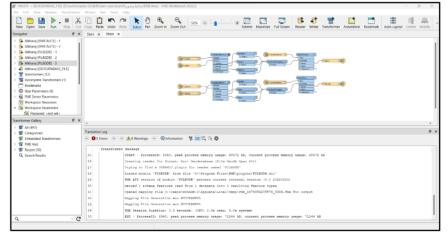


Figure 16. Model ETL BY FME Desk Creation for Al-Kurj Governorate

B. Decide on precise timing for data transmission that will be determined by the Governor and SDI project officials:

The governor and the SDI project officials will schedule a specific time for the transmission

and updating of data within the central database. Following the data transfer, an email will be sent to the governorate confirming the transmission and updating of data via the FME Server within the automated central database (Figure 17).

In the former line of the former line of the line of t	MULTI GEODATABASE_FILE (D\work\mast		bench 2022.2				-	0 X
The Gene See An Second			9		🗖 et et	-	<b>P</b> 121 1	nt 🗠 🗌
<ul> <li>Advance [SortNet12: -1]</li> <li>Advance [SortNet12: -2]</li> <li>Advance [FUCCE-12: -2]</li> <li>Advance [Local-22: -2]</li> <li>Advance [Local-22:</li></ul>			m Out	Extents Maximize Fu			Bookmark Auto-Layout Ce	
<ul> <li>A stand plotter 10</li> <li>A stand plotter 2</li> <li>B stand stand mot 10</li> <li>B stand stand mot 10</li></ul>	Navigator & X	Start x Main X						
	Advarg SPAULUTI - 2     Advarg SPAULUTI - 2     Advarg SPECED - 1     Advarge SPECED - 1	C D Enon	 Auto and Marcelland     Auto and A	re on model the to be the Connection of the Connection of the to be the connection of the to be the connection of the Co	A set of a s			, 8 ×
	~ ~ ~ ~ ~ ~ ~ ~ ~ ~ ~ ~ ~ ~ ~ ~ ~ ~ ~ ~							

Figure 17. Run the Model Using the FME Server

C. Confirming that the information in the central database is current and correct after transmission (SDI):

Two SDI project officers verify the data once it has been changed and moved within the central database, and it is then updated suitably in accordance with the central database's structure.

The study suggests applying these results in the Kingdom of Saudi Arabia's regions, and the government approves the creation of a national center to oversee and profit from the data in all ministries and government organizations' general budgets and strategic plans, as well as a central database that will serve as the source and point of reference for geospatial data for the Kingdom of Saudi Arabia's regions.

#### References

- Elghazali A. M., & Ibrahim, A. M. Z. (2023). A framework for an effective national spatial data infrastructure (SDI). *Journal of the Egyptian Society for Information Systems and Computer Technology*, 32(32), 94-110. https://doi.org/10.21608/jstc.2023.316317
- Ali, A. H. (2015). Developing spatial data infrastructure in Egypt. International Journal of Emerging Engineering Research and Technology, 3, 19-36.
- Dragicevic, S. (2004). The potential of web-based GIS. *Journal of Geographical Systems*, 6, 79-81.

- Ajmi, M., Hamza, M. H., Labiadh, M., Yermani, M., Ben Khatra, N., Al-Thubaiti, A. S., Moharrem, I. A., & El Arrim, A. (2014). Setting up a Spatial Data Infrastructure (SDI) for the ROSELT/ OSS Network. *Journal of Geographic Information System*, 6, 150-161. <u>http://dx.doi.org/10.4236/jgis.2014.62016</u>
- Alshehri, S. A. F. (2011). National spatial data infrastructure collaboration for the Kingdom of Saudi Arabia (unpublished Ph. D. Thesis). Faculty of Civil Engineering Institute of Engineering Surveying and Space Geodesy Centre for Geospatial Science, University of Nottingham, the Kingdom of Saudi Arabia.
- Steiniger, S., & Hunter, A.J.S. (2012). Free and Open Source GIS Software for Building a Spatial Data Infrastructure. In: Bocher, E. and Neteler, M., Eds., Geospatial Free and Open Source Software in the 21st Century, Lecture Notes in Geoinformation and Cartography, Springer, Berlin, Heidelberg, 247-261. <u>https://doi.org/10.1007/978-3-642-10595-1</u> 15

European Union's geospatial platform.

Geospatial portal Abu Dhabi.

- The National Center for Spatial Informatics (NSDI) of the Ministry of Planning and Economic Development of the Arab Republic of Egypt.
- The National Geospatial Platform, Saudi Survey Authority.